

### Welcome

**ATKINS** 

Welcome to the Winter 2020/2021 issue of the East West Rail Alliance project newsletter. I hope you are all keeping safe and well in these challenging times.



Despite the additional challenges Covid-19 presented in 2020, I am pleased to report that - as a critical national infrastructure project - and thanks to the commitment of the team and the measures we have put in place to keep our project team as safe as possible - we have continued to operate throughout the pandemic so far and remain committed to doing so.



2020 was a significant year for the Alliance and the EWR2 project. In February 2020 the Transport Works Act Order for the project was awarded, which sparked an intense period of working collaboratively with local planning authorities to get all the permissions and consents needed for the project in place. Once again, I would like to thank everyone who supported the successful completion of this phase of the project and enabled the



Now, twelve months on, the main construction compounds are nearly all operational and the highway improvement works are well advanced in all areas across the project. Within the project boundary we have carried out the essential environmental

Alliance to commence the construction

Read the interactive, electronic version of this newsletter by scanning the QR Code:





works.

Traffic has been successfully diverted at Charbridge Lane



A section of Bletchley flyover is removed

and ecological mitigation works and made the site ready for the new railway construction.

We have also been able to progress a number of our main construction activities, such as carrying out bridge repairs, dismantling the sections of the Bletchley Flyover, and opening the temporary traffic diversion which is required to facilitate the construction of the new overbridge at Charbridge Lane.

In another significant development for the project, in the last week the government has confirmed its funding commitment to the scheme by providing the £760m required to complete the project. With full funding in place the Alliance can now focus on continuing our collaboration with our partners and supply chain to deliver this challenging infrastructure project.

2020 was a key year for establishing the project and preparing for the construction delivery. 2021 will be equally as critical as the project targets to achieve completion of most of the main civil works. We are acutely aware that setting up our sites has caused disruption across the project areas and we sincerely apologise for the inconvenience this has caused. Going forward we will continue to strive to plan and deliver our works so as to minimise the disruption for local residents and businesses. We remain committed to engaging with the community and listening to feedback so that we can improve our performance.

Thank you for your continued support and interest in the project.

Mark Cuzner, Alliance Director



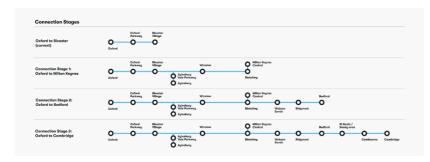
# £760m commitment made to support delivery of next phase of East West Rail

We're delighted that the Government has announced £760 million to support the delivery of the East West Rail line between Oxford and Bletchley/Milton Keynes and means this section of East West Rail is expected to be up and running by 2025.

Delivery of this stage is expected to provide work for 1,500 people, injecting an estimated £1.1bn pounds into the local economy.

The investment announcement also sees the East West Railway Company (EWR Co), set up by the Secretary of State for Transport in 2018 to develop and oversee the delivery of East West Rail, set out a phased approach to delivering the East West Rail project. EWR Co is designing the delivery of the service with the community in mind, by minimising disruption to local communities, spending taxpayer money in the best way, and delivering reliable services. To do this East West Rail will be delivered in three "Connection Stages", which relate directly to a full journey – not just a piece of track:

- Connection Stage One: Oxford to Bletchley and Milton Keynes Connection Stage Two: Oxford to Bedford
- Connection Stage Two: Oxford to Bedford
- Connection Stage Three: Oxford to Cambridge



East West Rail Connection Stages

#### What does this mean for your area?

For Connection Stage 1 – communities between Oxford and Bletchley and Milton Keynes – East West Rail Alliance will continue to deliver construction works for this section of the railway on behalf or EWR Co. This includes:

- Constructing a new station at Winslow and new high-level platforms at Bletchley station
- Making railway crossings safer
- · Upgrading track and infrastructure

While EWR Alliance is carrying out the construction works between Bicester and Bletchley, EWR Co is also designing the section of the railway between Bletchley and Cambridge.

The Alliance is responsible for the construction of the Bicester – Bletchley section of Connection Stage One and receiving the funding for this stage of the project means we can continue our work already started at Bletchley Flyover, Winslow Station and across the whole project footprint.

#### **Consultation in 2021**

EWR Co is planning a non-statutory public consultation soon to hear your views on proposals for the exact route of the new section of railway line that would run between Bedford and Cambridge. The consultation will also cover more detailed plans for sections of the line between Oxford and Bedford which we have developed in response to earlier consultation with our stakeholders and communities.

#### Find out more here:

https://eastwestrail.co.uk/latestnews/project-updates/consultation-inearly-2021



# **Bletchley Flyover Update**

Since April 2020, the Alliance has been dismantling sections of the 1960s-built Bletchley flyover so that a new flyover can be built to modern standards.

Three of the largest mobile cranes in the UK have been used to remove huge sections of the flyover, with many of the lifts needing to take place overnight so as not to impact the operation of the West Coast Main Line below – one of the busiest railways in Europe.

As part of the work, 14 of the flyover's 37 spans that crossed the West Coast Main Line and Buckingham Road have been dismantled. The first span, which weighed in at a hefty 295 tonnes, was lifted out at the end of April 2020 with the following spans removed over the course of the summer and autumn.

The final span was lifted out by crane in October and the last of the supporting piers and pillars were removed over the weekend of 9-10 January 2021.

In addition to the dismantling works, over Christmas Day and Boxing day, the team in Bletchley completed a 50-hour possession whilst the West Coast Main Line was closed, installing 130m of new overhead line equipment.



A pier from Bletchley flyover is lifted from the West Coast Main Line



Precast concrete bridge abutments are installed at Station Road

# Temporary Traffic Diversion Opened at Charbridge Lane

In the early hours of Tuesday 19 January, a new temporary diversion road opened to road traffic on Charbridge Lane. Opening the traffic diversion was a major milestone for the project team, as it means the Alliance can now start to build the new overbridge which will carry traffic over the new East West Rail line once it is built. It is expected that the temporary diversion will be in place until the summer of 2022. During this time access to Tythe Barn and the local allotments will remain in place.

Elsewhere on the project we have continued to carry out bridge refurbishment and repair works, and have opened several of our construction compounds, built 'haul roads' for construction traffic to travel between a number of sites and made highways improvements to ensure local roads are able to cope with construction traffic and relieve any potential congestion at entrances to our sites. In addition, we have completed drainage works at Winslow cutting ahead of the construction of the new Winslow Station, and we have undertaken a variety of environmental mitigation works to reduce our impact on the environment.



# **Traffic Management**

Prior to Christmas we received a number of complaints regarding mud on the roads, this was also raised at our monthly Buckinghamshire Community Board meeting on 10th December where councillors raised their concerns. We take our obligations to road safety and our commitments under the TWAO seriously and have carried out a number of actions to ensure roads are kept as clean as possible.

As part of our plan to restore roads to the required state, prior to Christmas we carried out a full location to location survey along the whole route to thoroughly assess conditions and put in place additional cleaning, extra road sweepers and deployed additional manpower to remove material tracked onto Furze Lane, which was highlighted as particularly muddy.

Moving forward we have a back-to-black wet wash sweeper which has been deployed to areas identified as particularly problematic. This sweeper is deployed at least once a week and is in addition to our normal regime of street sweeping every day. Our 24hr mobile security patrol, as a further measure, will now be monitoring the conditions of the roads in our areas of responsibility to ensure we receive early warning of spills and hazards, thus enabling us to respond in the quickest manner possible. Street sweepers will continue to be targeted at problem areas and compounds will be developed as quickly as possible and have tarmacked internal roads which will alleviate vehicles tracking mud onto the roads.

Wheel washers are installed at Bicester, Poundon and Bletchley, and will be installed at Winslow, Newton Longville, Swanbourne, Queen Catherine Road and Verney Junction once received from our supplier. We plan on Winslow and Newton Longville being installed week of 18 January 21, followed by Swanbourne two weeks later and finally Queen Catherine Road and Verney Junction by the end of February. In the meantime, we have jet washes in place at Winslow which was identified as an area of particular concern.

#### Salt spreading

A sub-contractor and additional plant is being employed to salt those sections of road that are not normally covered by Buckinghamshire Council for East West Rail designated supply routes or where a section of road has been specified as a recommended diversion to East West Rail road works.

# **Creating Social Value**

With the ongoing pandemic, many of the community engagement projects the Alliance had planned for 2020 were naturally postponed. Despite that, we have continued to engage with the local community, carrying out a number of projects at a safe, social distance whilst also continuing to carry out charitable activity raising money for local and national charities.

Shortly before Christmas, Alliance project team members held a food collection for Winslow Rotary Club, who went on to distribute the donations amongst local food banks in Winslow, Buckingham and surrounding villages.

The team also raised £320 for Save the Children's Christmas Jumper campaign and colleagues at our construction compound in Bicester – in partnership with our supply chain partners, Buckingham Group, raised a fantastic £1,053.50 by holding a series of cake sales, curry lunches and a raffle. Our thanks to Buckingham Group, who then donated an extra £1,000 to the total, which will be split between three local charities: Marsh Gibbon Pre School, The Hummingbird Cancer Support and Therapy Centre and Aspire Oxfordshire Community Enterprise (for homeless, vulnerable and poverty-stricken people).

Finally, a team of volunteers from the Alliance have been carrying out gardening improvements a refurbishment at Grendon Underwood School, with plans to complete further work with the school in February 2021.



Our team at A1 raised over £2,000 for local charities last Christmas



# **Biodiversity Net Gain Strategy Published**

The EWR Alliance has committed to creating a 10% Biodiversity Net Gain through the delivery of the EWR2 project. We believe we are the largest UK infrastructure project to commit to this ambitious goal and in order to help us achieve our target, the Alliance has worked closely with Natural England and various environmental bodies to create a Biodiversity Net Gain Strategy, which was submitted to the relevant Local in late 2020 and is now awaiting approval.

The Alliance is working closely with stakeholders to identify opportunities to support us in achieving a 10% net gain in biodiversity across the project and will be running workshops and, if possible, site visits in 2021.

The Alliance has been busy delivering some fantastic benefits to wildlife and has so far constructed a network of Ecological Compensation Sites (ECS) across the project which combined equal the size of the urban area of Winslow. Through monitoring visits, our ecologists have confirmed use of these sites by bats, great crested newts, badger, reptiles, and a host of other protected and notable species. You can read more about the development of our "B24" ECS site below.

With the support of our valued stakeholders we look forward to the exciting things to come in our future Biodiversity Net Gain journey on EWR2.



Our Ecological Compensation site near Winslow



7000 trees have been planted at our ECS near Winslow

# A year in the life of an Ecological Compensation Site

A key component of the Alliance's Sustainability strategy and our commitment to have a Biodiversity Net Gain of 10% is the creation of Ecological Compensation Sites ECS across the project.

These strategically located sites have been established to help us offset the environmental impact of the project by providing large areas of land for the environment to flourish. The Alliance has established 9 of the 20 ECS due to be created, and has been planting trees, flora and fauna, translocating calcareous grass and other plant species from areas we will be working and providing new habitats for local wildlife.

Many of the sites have been transformed from low value, arable land into purpose-built havens designed to benefit invertebrates, butterflies, birds, bats, great crested newts, otters and badgers.

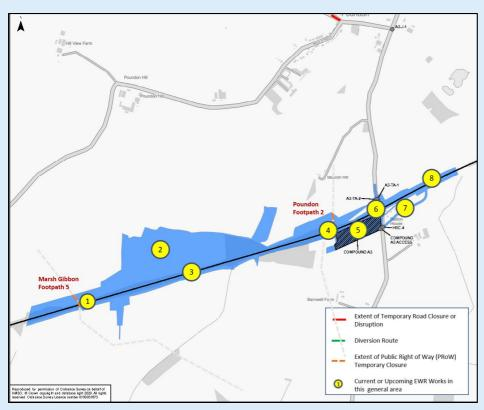
One of the largest ECS sites we have created is the "B24" site near Winslow. Scroll through the gallery below to see how the B24 site has developed over the past twelve months.



# Progress in your area - Marsh Gibbon, Poundon, Charndon & Twyford

The coded maps in this section mark out areas of Marsh Gibbon, Poundon, Charndon & Twyford where we will be working. Use the numbers to find out what is happening in each area, and what activity is coming up in the next three months.

#### **Marsh Gibbon**



#### 1. Marsh Gibbon Footbridge

**Description:** We will build a new footbridge to allow people to cross the new railway safely.

**Duration:** Work started in late 2020 and is due for completion in winter 2021.

**Disruption:** The footpath will be closed intermittently during this work. Signage will be displayed to advise as to when the closures will be in place.

**Upcoming Activity:** Over the next few months we will be piling and constructing the foundations needed for the new footbridge. This involves driving piles into the ground and constructing a concrete mat on top of the piles to provide a suitable, stable foundation for the new bridge.

#### 2. Environmental Compensation Site

These sites have been established to mitigate our impact on the local ecology. They include the creation of aquatic habitat features like river back waters, grasslands, scrub and woodland with specific species and features for badger, otter, reptiles, great crested newts, bats, butterflies etc.No works are planned on any of these sites until the weather improves in late spring.

#### 3. Railway works

Track formation earthworks will start in Spring 2021 using the newly constructed compounds at Poundon. The track formation provides the surface on which the new railway track will be built. The installation of the track is due to begin in summer of 2022. In addition, we are currently building new haul roads for our construction traffic to use in these areas to minimise our use of public highways. The majority of these haul roads are complete with only one remaining under construction.

#### 4. Poundon Footbridge

Description: We will build a new footbridge to allow people to cross the new railway safely.

Duration: Work began in late 2020 and is due for completion in autumn 2021.

Disruption: The footpath will be closed during this work. Signage will be displayed to advise as to when the closures will be in place.

**Upcoming Activity:** Over the next few months we will be piling and constructing the foundations needed for the new footbridge. This involves driving piles into the ground and constructing a concrete mat on top of the piles to provide a suitable, stable foundation for the new bridge.

#### 5. Poundon/Marsh Gibbon compound

**Description:** We will build a compound to provide staff offices, welfare facilities and materials storage. The compound will be used for the duration of our construction work.

**Duration:** Work on the construction of the new compound began in summer 2020, with archaeological investigations currently taking place, as well as work to prepare the site for the construction of the compound. When our work has been completed the site will be re-instated to its former condition in late 2022.

**Disruption:** There will be partial and full road closures in the area over the next three months as the local traffic routes are improved and the access to our Poundon Compound constructed. This will be carefully coordinated with other works in the area to minimise disruption. All closures will be published on <u>one.network</u> and appropriate signage will be displayed.



**Upcoming Activity:** Over the next three months we will continue the highway upgrades and build the entrance to the compound opposite Main St, Poundon. In addition, we will be completing the construction of the site compound.

#### 6. Station Road underbridge replacement works

Description: We will replace the existing bridge deck with a new steel deck and repair and strengthen the bridge structure to accommodate the new railway.

Duration: Work will start in spring 2021 with the demolition of the structure and is due for completion in autumn 2021.

**Disruption:** There will be some temporary road closures during the spring and in late summer, which will be notified on <u>one.network</u> and appropriate signage will be displayed.

Upcoming Activity: The work will begin in spring 2021 as detailed above.

#### 7. Haul road construction

**Description:** We will construct a new haul road which will allow us to move our construction vehicles and machinery across some of our sites which will minimise disruption to local roads.

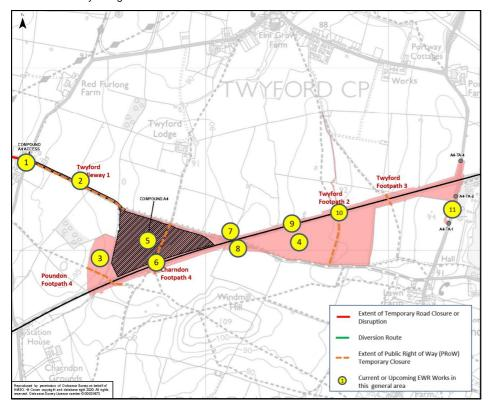
Duration: Work on the haul road began in summer 2020 and is due for completion in spring 2021.

Disruption: There will be a number of temporary, short-term partial road closures as we construct the access to the haul road. All road closures will be published on <a href="mailto:one-network">one-network</a> and appropriate signage will be displayed. In addition, there will be marshalling of construction traffic throughout 2021 as the haul road comes into use. The haul road will reduce the amount of construction traffic that would use the local road network within the area.

Upcoming Activity: Finalising the construction of a Haul Road around the bridge at Station Road.

#### 8. Railway works

From spring 2021, the track formation earthworks will start using the newly constructed compounds at Poundon. The track formation provides the surface on which the new railway track will be built. The installation of the track is due to begin summer of 2022. In addition, we are currently building new haul roads for our construction traffic to use in these areas to minimise our use of public highways. The majority of these are complete with one currently being constructed.



#### **Poundon**

#### 1. Main Street, Pundon road improvements

**Description:** We will carry out junction improvements and road widening between the A4421 and Poundon to allow construction traffic to keep to the agreed construction traffic routes on main roads and minimise traffic using local public roads.

**Duration:** Work began in summer 2020 and is due for completion in early 2021.

**Disruption:** There will be an increase in construction traffic and there will be partial and full highway closures during the road improvement works. All road closures will be published on <a href="mailto:one.network">one.network</a> and appropriate signage will be displayed.

**Upcoming Activity:** Over the next three months, the road improvement works will continue on Main Street and Mill Lane. In addition, we will begin creating the access routes for the compound from the highway (Station Road). We will also be clearing vegetation from the old railway line.

# 2. Twyford Bridleway 1 haul road construction

Description: We are carrying out work to

the current bridleway for construction traffic. This will allow us to move our construction vehicles and machinery across some of our sites which will minimise disruption to local roads.

**Duration:** This haul road will form part of the traffic route to be used in conjunction with the compound at Green Lane Twyford from summer 2020 through to summer 2022.

**Disruption:** Once the access is built, construction traffic will begin using the route until the compound is removed once work is completed in late 2022.



**Upcoming Activity:** The majority of the construction work is complete, with the entrance opposite Main St Poundon planned for construction in early 2021.

#### 3 & 4. Environmental Compensation Sites

These sites have been established to mitigate our impact on the local ecology. They include the creation of aquatic habitat features like river back waters, grasslands, scrub and woodland with specific species and features for badger, otter, reptiles, great crested newts, bats, butterflies etc.

No works are planned on any of these sites until the weather improves in late spring.

#### 5. Green Lane, Twford compound construction

**Description:** A compound has been built to provide offices, welfare facilities and materials storage which will be used intermittently throughout the duration of our construction work.

**Duration:** Work started in summer 2020 and once work has been completed the site will be re-instated to its former condition in late 2022

**Upcoming Activity:** Over the next few months the compound will be used to start earthworks to the railway corridor.

#### 6. March Gibbon overbridge repair

**Description:** We will carry out repairs and upgrade the existing bridge that goes over the railway at Marsh Gibbon. This will include a new bridge deck, brickwork repairs, new waterproofing and re-surfacing.

**Duration:** Work will start in late spring 2021 and is due for completion in the summer of 2021.

**Disruption:** During the repair works the footpaths under the bridge will be temporarily closed.

**Upcoming Activity:** Over the next three months we will clear the site and undertake the initial demolition of the main span of the existing bridge ready for a replacement precast concrete span to be installed.

#### 7. Green Lane overbridge improvement

**Description:** We will carry out repairs and upgrade the bridge that goes over the railway at Green Lane. This will include brickwork repairs and new waterproofing.

**Duration:** Work will start in autumn 2021 and is due for completion in early 2022.

**Disruption:** There will be an increase in construction traffic accessing the site from Station Road through to the compound at Green Lane.

**Upcoming Activity:** Apart from the compound construction, no works are planned on this structure until autumn 2021.

#### 8. Railway works

In spring 2021 we will begin preparing the ground for the new railway to be constructed in these areas. The installation of the track is due to begin summer of 2022. In addition, we are currently constructing new haul roads for our construction traffic to use in these areas to minimise our use of public highways.

#### 9. Twyford footbridge construction

**Description:** We will build a new footbridge to allow people to cross the new railway safely.

**Duration:** Work began in winter 2020 and is due for completion in late 2021.

**Disruption:** The footpath will be temporarily closed whilst we build the new footbridge across the railway.

**Upcoming Activity:** Piling works needed to provide the foundation for the new footbridge will start in February 2021. This involves driving piles into the ground and constructing a concrete mat on top of the piles to provide a suitable, stable foundation for the new bridge.

#### 10. Access point construction

**Description:** We will construct a new access from the highway (Main Street) to provide construction access on to the railway alignment. There will also be some upgrade works to the Main Street railway bridge to improve safety. This will include the installation of new parapets and general repairs.

**Duration:** Work will start in winter 2021 and is due for completion in summer 2022.

**Disruption:** There will be temporary partial closures of the highway during the works. All road closures will be published on <u>one.network</u> and appropriate signage will be displayed.

**Upcoming Activity:** Over the next few months we will be improving the highway and clearing vegetation in preparation for starting the construction of the access point later in the year.

For any queries or questions please contact us on: <a href="mailto:publicinformation@ewralliance.co.uk">publicinformation@ewralliance.co.uk</a>











#### Scheme wide earthworks programme

In November 2020 the Alliance began its main earthworks and drainage programme in the Bicester Fringe area. This involves preparing and forming the earthworks required for the construction of the railway infrastructure and track, for example by creating embankments, slopes and cuttings needed for trains to run smoothly. We have aimed to minimise the amount of earthworks required by utilising the existing railway land wherever possible, however, to ensure East West Rail meet modern specifications, it will be necessary to complete circa 1 million m3 of earthworks.

The earthworks programme will be delivered by our two supply chain specialists, J Murphy & Sons and Buckingham Group, who will both be operating out of the construction compounds we are establishing along the route. Most of the work will take place on the railway line itself, however residents may see an increase in construction traffic as the works are completed and there may occasionally be roadworks and closures required in certain locations. These will publicised on one.network and appropriate signage will be displayed.

The list below provides a summary of our earthworks programme across the project.

- Jarvis Lane Charbridge Lane (approx. 0.5km): Late 2020 spring 2021
- Charbridge Lane to Marsh Gibbon (approx. 3.5km): summer 2021 early 2022
- Marsh Gibbon to Main Street, Charndon (approx. 4.5km): spring 2021 summer 2021
- · Charbridge Lane overbridge (phase 1): completed early 2021
- Charbridge Lane (phase 2): spring 2021 late autumn 2021
- Charbridge Lane (phase 3): late 2021 spring 2022
- Charbridge Lane (phase 4): spring 2022 summer 2022
- Station Road Launton: spring 2021 late autumn 2021
- Queen Catherine Road to Verney Junction (approx. 3km): spring 2021 late autumn 2021
- Queen Catherine Road embankments: spring 2021 summer 2022
- Verney Junction Overbridge south approach: Spring 2021 early 2022
- Winslow New Station Furze Lane Compound: spring 2021 early 2022
- Whaddon Road, Newton Longville to Station Road, Swanbourne Compound: spring 2021 spring 2022
- Whaddon Road, Newton Longville to Station Road Compound: spring 2021 winter 2021
- Whaddon Road, Newton Longville to Whaddon Road Compound: spring 2021 late 2021
- Whaddon Road, Newton Longville to Bletchley Road Compound: spring 2021 late autumn 2021

 $\rightarrow$ 

For any queries or questions please contact us on: <a href="mailto:publicinformation@ewralliance.co.uk">publicinformation@ewralliance.co.uk</a>







